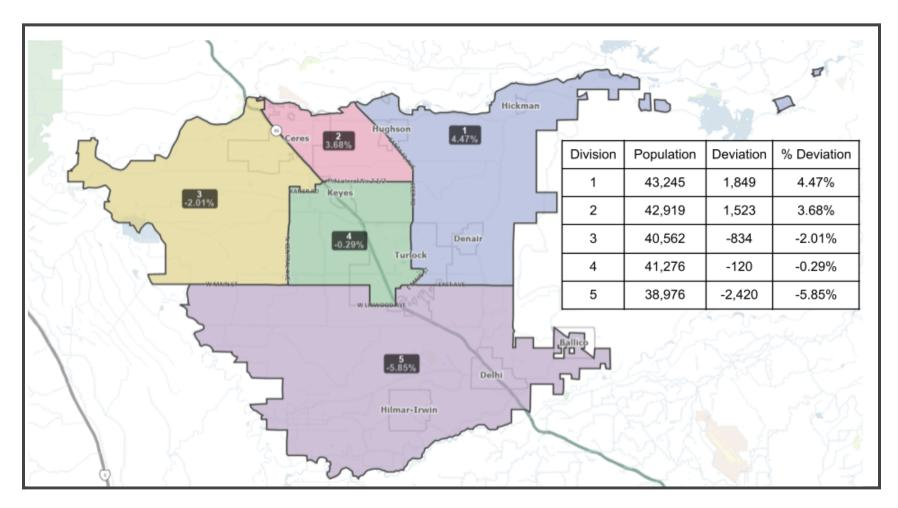
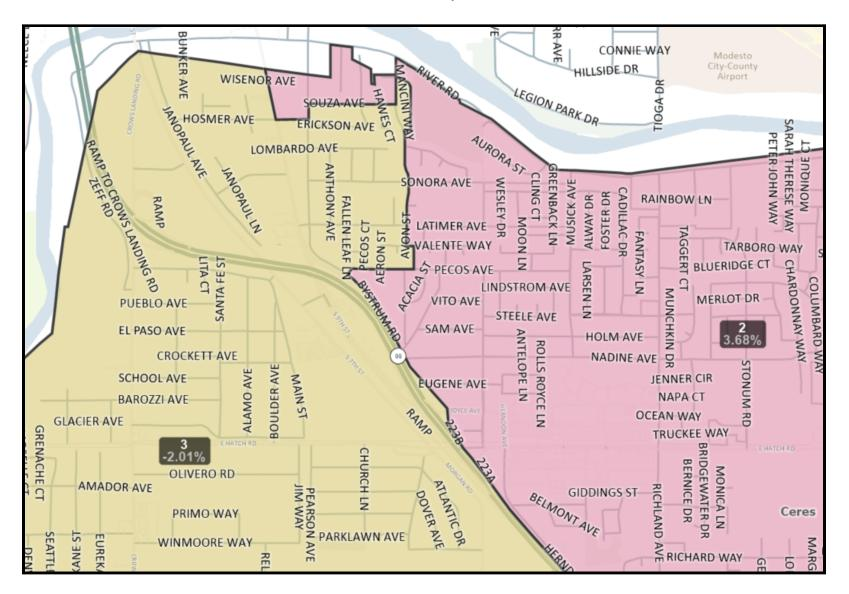
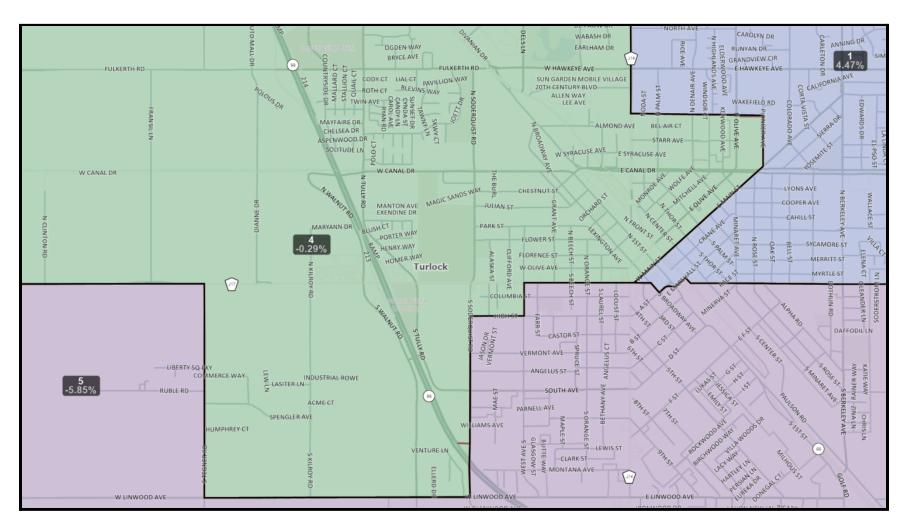
Current Division Map



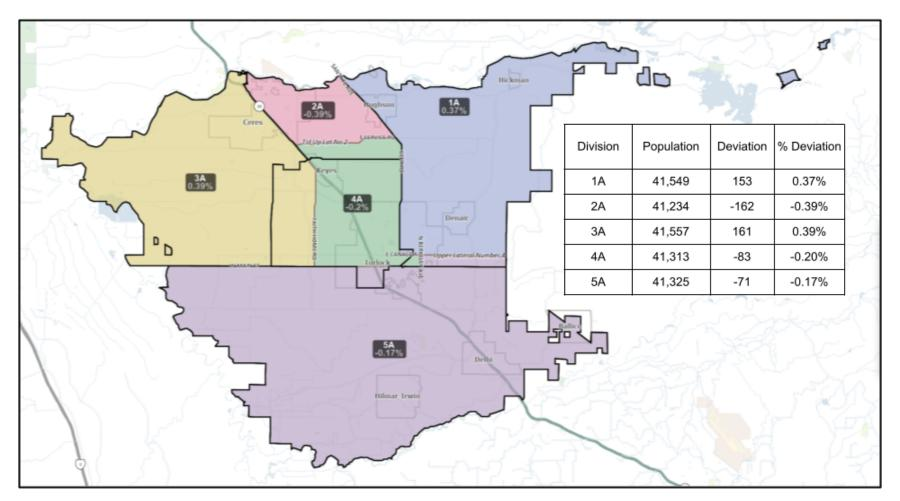
Current Divisions: Boundary between 2 and 3



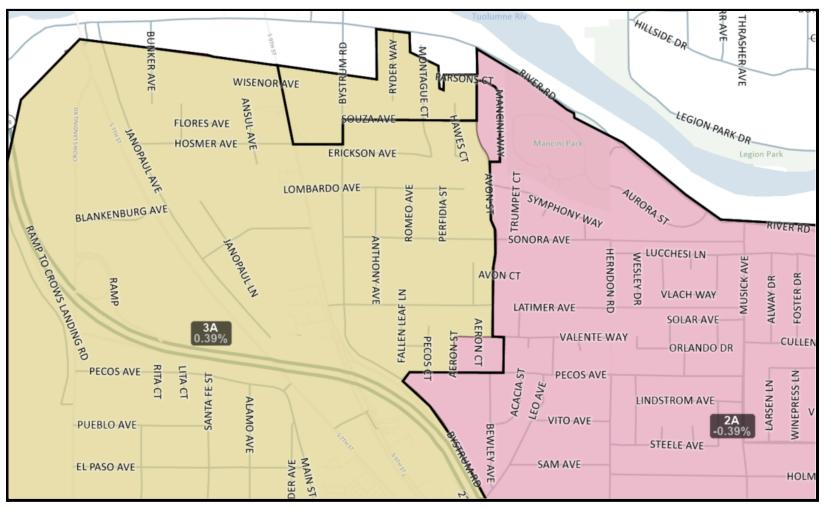
Current Divisions: Boundary between 1, 4, and 5



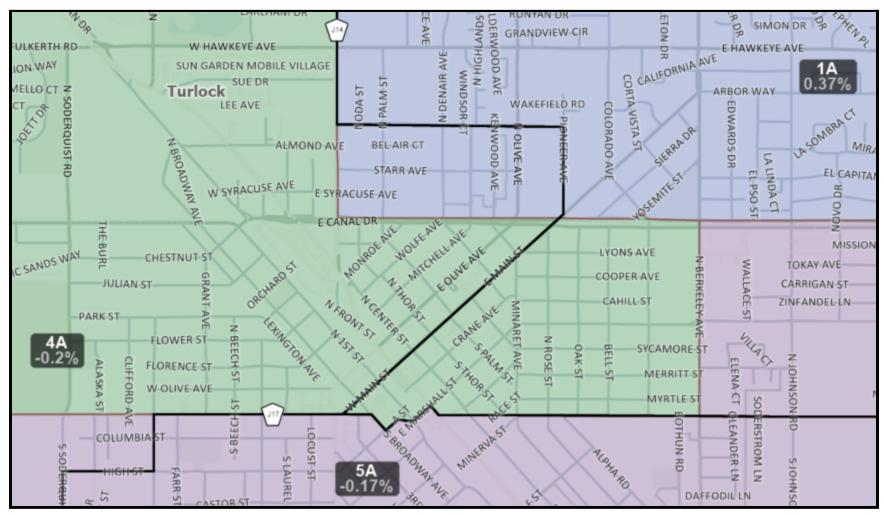
Option A



Option A: Boundary between 2A and 3A

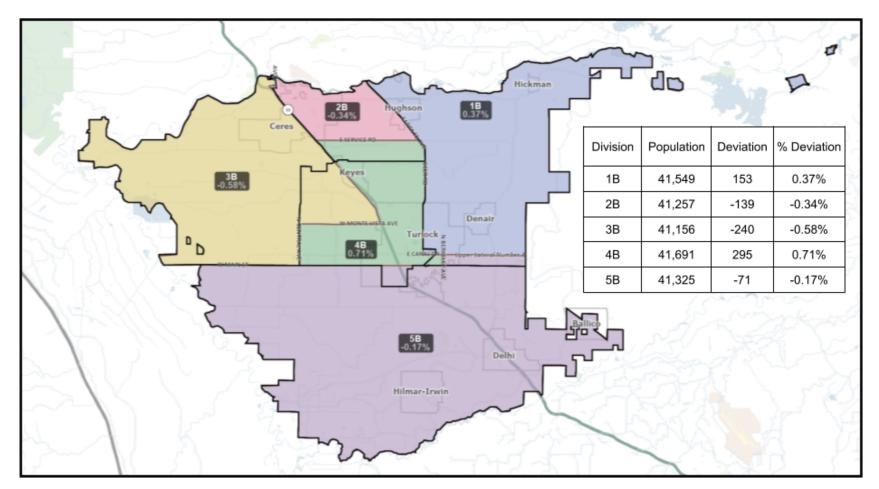


Option A: Boundary between 1A, 4A, and 5A

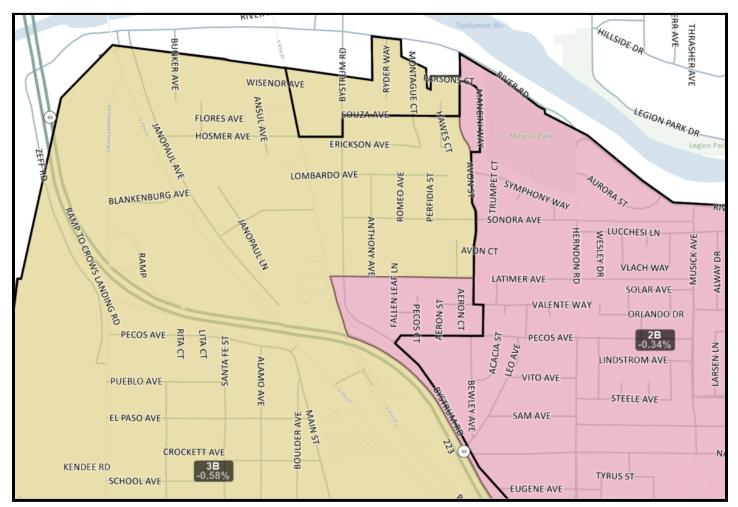


Current division boundaries are shown in **black**. Proposed division boundaries are shown in **brown** and filled in with color. Options A, B, and C all maintain this same boundary between Divisions 1, 4, and 5.

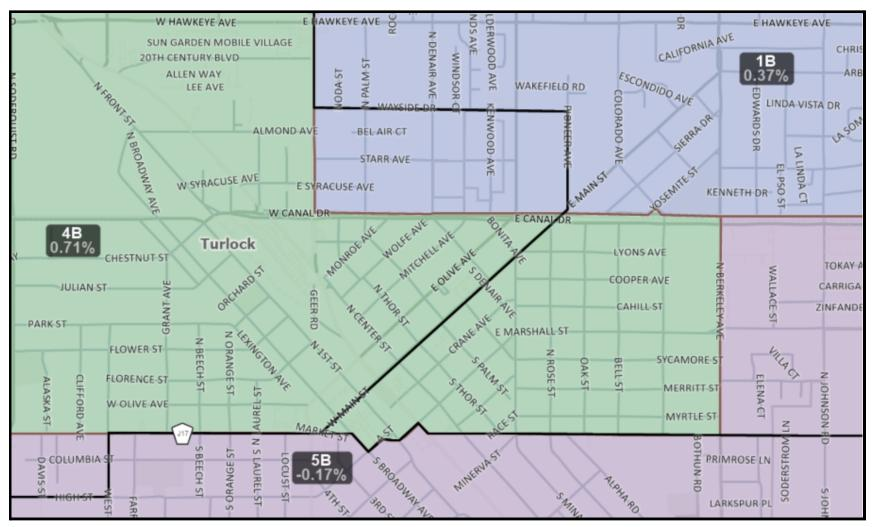
Option B



Option B: Boundary between 2B and 3B

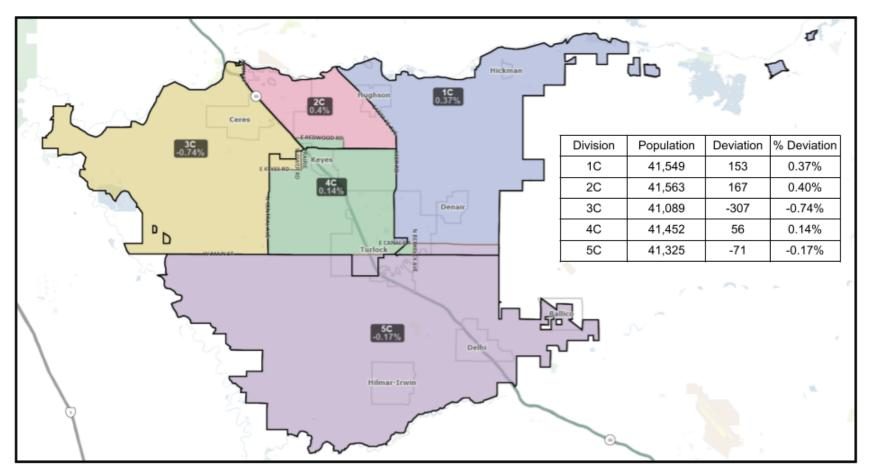


Option B: Boundary between 1B, 4B, and 5B

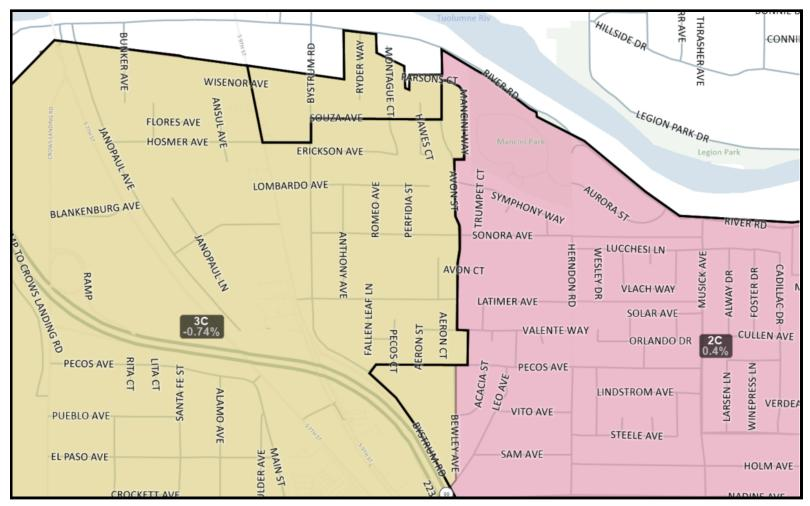


Current division boundaries are shown in **black**. Proposed division boundaries are shown in **brown** and filled in with color. Options A, B, and C all maintain this same boundary between Divisions 1, 4, and 5.

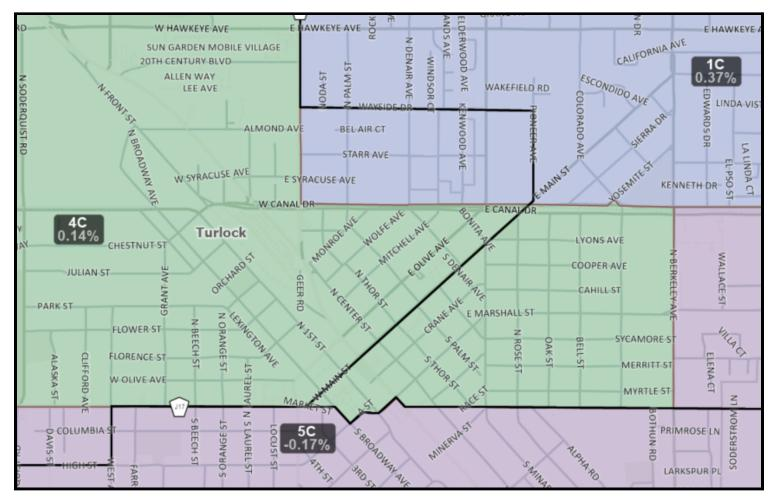




Option C: Boundary between 2C and 3C



Option C: Boundary between 1C, 4C, and 5C



Current division boundaries are shown in **black**. Proposed division boundaries are shown in **brown** and filled in with color. Options A, B, and C all maintain this same boundary between Divisions 1, 4, and 5.